ADDITIONAL PAPERS

SPECIAL LICENSING SUB COMMITTEE

Thursday, 12th December, 2024, 7.00 pm - Microsoft Teams (watch the live meeting <u>here</u> and watch the recording <u>here</u>)

Members: Councillors Anna Abela (Chair), Makbule Gunes and Adam Small

Quorum: 3

6. APPLICATION FOR A NEW PREMISES LICENCE AT 78 WEST GREEN ROAD, TOTTENHAM, LONDON N15 5NS (TOTTENHAM CENTRAL) (PAGES 1 - 10)

To consider an application for a new premises licence.

Nazyer Choudhury, Principal Committee Co-ordinator Tel – 020 8489 3321 Fax – 020 8881 5218 Email: nazyer.choudhury@haringey.gov.uk

Fiona Alderman Head of Legal & Governance (Monitoring Officer) George Meehan House, 294 High Road, Wood Green, N22 8JZ

Tuesday, 10 December 2024



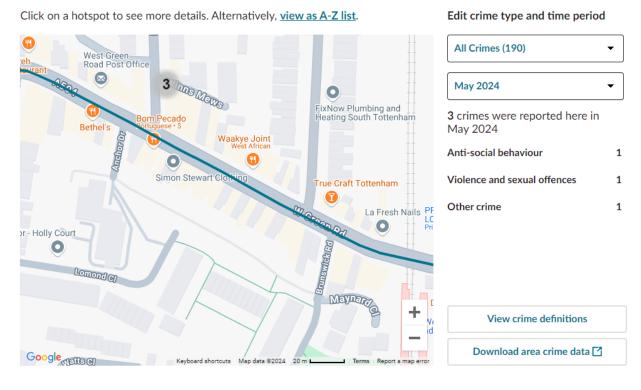
This page is intentionally left blank



Crime & ASB Data in the vicinity of 78 West Green Road TOTTENHAM N15 5NS

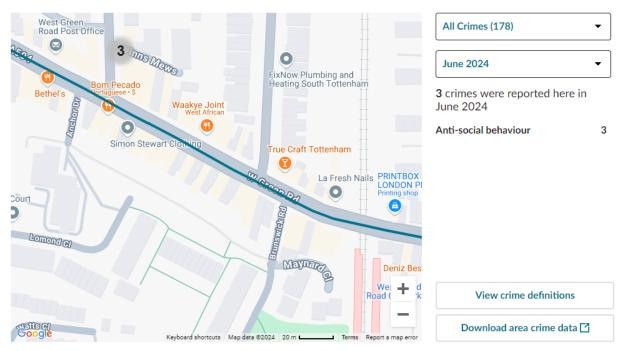
Source: Police.UK Crime Mapper

May 2004



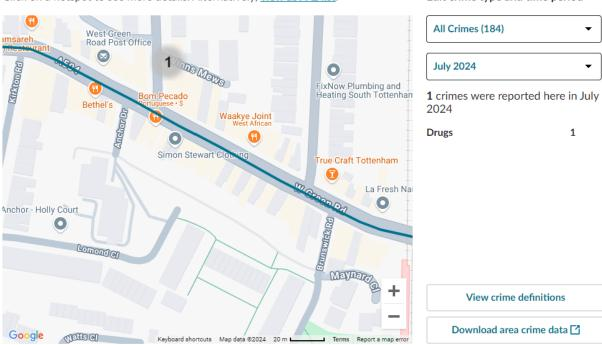
Jun 2024

Click on a hotspot to see more details. Alternatively, view as A-Z list.



Edit crime type and time period

Jul 2024



Aug 2024

Click on a hotspot to see more details. Alternatively, view as A-Z list.



Edit crime type and time period

All Crimes (188)	•
August 2024	•
6 crimes were reported here in August 2024	
Robbery	2
Anti-social behaviour	1
Criminal damage and arson	1
All other crime	2

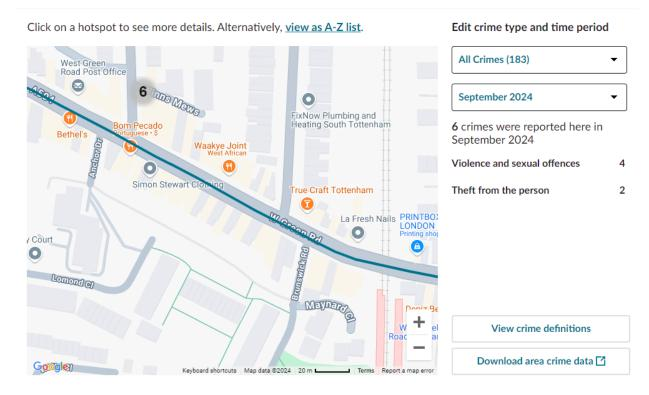
View crime definitions

Download area crime data 🗹

Click on a hotspot to see more details. Alternatively, view as A-Z list.

Edit crime type and time period

Sep 2024



Oct 2024

Click on a hotspot to see more details. Alternatively, view as A-Z list.



Edit crime type and time period

All Crimes (163)	•
October 2024	•
4 crimes were reported here in October 2024	
Anti-social behaviour	1
Other theft	1
Theft from the person	1
All other crime	1

View crime definitions

Download area crime data 🖸

S182 Guidance:

Para 2.27

"Beyond the immediate area surrounding the premises, these are matters for the personal responsibility of individuals under the law. An individual who engages in ASB [etc] is accountable in their own right."

Localised Stats to 78 West Green Road, TOTTENHAM N15 5NS:

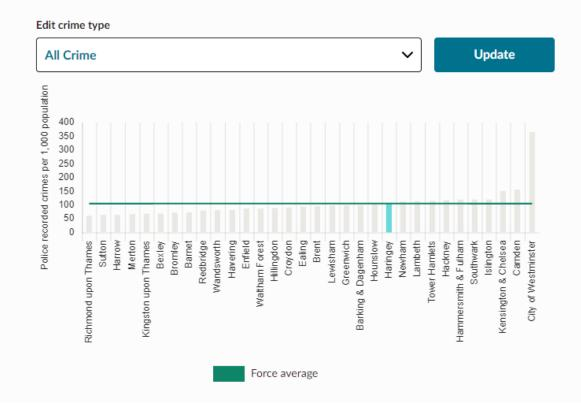
Month	Robbery	Drugs	Other	Theft from Person	Crim Dam	Violent/ Sexual	ASB	Total
May 24			1			1	1	3
Jun 24							3	3
Jul 24		1						1
Aug 24	2		2		1		1	6
Sep 24				2		4		6
Oct 24			1	1		1	1	4
Total	2	1	4	3	1	6	6	23
	6 inci	idents ov	er 6 mont	hs = Avera	ge of 3.8	33 incident	s pcm	
			That's 1 ii	ncident ev	ery 8 da	ys		

METROPOLITAN POLICE	Tottenham Central					
	• View area boundary	Search another area				
f Overview	Crime map	Stop and search	II. Statistics			
Top reported crimes Most commonly reported crimes duri	ng Oct 2024	Crime levels overview Crime for last year				
Anti-social behaviour	40	Crime pe	er Month			
Violence and sexual off	ences 32	400-				
Other theft	17	200	<u> </u>			
Drugs	15	0 Nov Dec Jan Feb Mar Ap 2023 2023 2024 2024 2024 202				

Crime in Haringey compared to other London Boroughs

Crime in Haringey compared with crime in other areas in the Metropolitan Police force area

In the year ending June 2024, the crime rate in Haringey was higher than average for the Metropolitan Police area



Page 8

Crime Changes over Time in Haringey

Crime changes over time in Haringey and in the Metropolitan Police force area

In the quarter ending June 2024, the crime rates were:

- · down in Haringey
- up in the Metropolitan Police force area

compared with the corresponding quarter in 2023.



Page 9

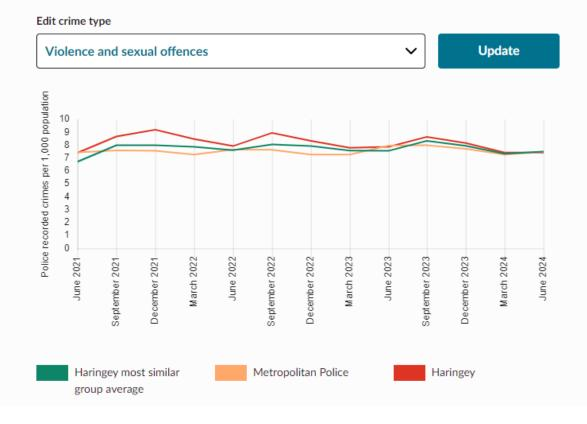
Violence & Sexual Offences over Time in Haringey

Crime changes over time in Haringey and in the Metropolitan Police force area

In the quarter ending June 2024, the violence and sexual offences crime rates were:

- down in Haringey
- · down in the Metropolitan Police force area

compared with the corresponding quarter in 2023.



Page 10

Public Order Offences over Time in Haringey

Crime changes over time in Haringey and in the Metropolitan Police force area

In the quarter ending June 2024, the public order offence rates were:

- down in Haringey
- · down in the Metropolitan Police force area

compared with the corresponding quarter in 2023.

